

Annual Disclosure Report Fiscal Year Ending June 30, 2023

Riverside County
Community Facilities District No. 03-1
(Newport Road)
Special Tax Refunding Bonds, Series 2014

Prepared For



March 2024



Table of Contents	S	
Sections		
Section 1.	District Profile	1
Section 2.	Special Taxes	
Section 3.	Property Ownership	3
Section 4.	Overview of Development Status and Absorption	4
Section 5.	Payment History	5
Section 6.	Bond Funds	7
Section 7.	Significant Events	8
Tables		
Table 2-1.	Special Tax Levy	2
Table 3-1.	Largest Property Owners Based on Total Special Taxes Levied	3
Table 3-2.	Value-to-Lien Ratios Based on Assessed Values	3
Table 5-1.	Special Tax Delinquency Summary	5
Table 6-1.	Investment Portfolio	7

Appendices

Appendix A. Debt Service Schedule

Appendix B. District Boundary Map

CUSIP Numbers

Year	CUSIP	Year	CUSIP	Year	CUSIP
2022	76911FSL9	2025	76911FSP0	2030	76911FSQ8
2023	76911FSM7				
2024	76911FSN5				

The information herein for Community Facilities District No. 03-1 of the County of Riverside, (the "District" or "CFD No. 03-1") was prepared by Webb Municipal Finance, LLC and the Riverside County Executive Office, as Administrators. Except as otherwise noted all information is current as of September 30, 2023.

Community Facilities District No. 03-1 (Newport Road)
Special Tax Refunding Bonds, Series 2014

Project Description

The District was formed to fund the acquisition and construction of facilities including Newport Road as a six lane urban arterial with raised center median from Menifee Road to Winchester Road (State Highway 79) with required drainage appurtenances and connectors to existing streets. All of the public facilities funded have been accepted/dedicated by the appropriate public agency.

Project Location

The District is irregular in shape and consists of low mountains to rolling hills and level farm land. The district is generally located in the Menifee/Winchester Valley area, partially in the eastern portion of the City of Menifee and partially in an unincorporated portion of south Riverside County, about 35 miles southeast of the City of Riverside and 65 miles north of San Diego, west of the City of Hemet and north of the cities of Murrieta and Temecula. Specifically, the District is located east of Menifee Road, south of Simpson Road, north of Holland Road and west of Highway 79.

Series 2014 Bonds

The Special Tax Refunding Bonds, Series 2014 (the "Bonds") in the amount of \$14,390,000, with interest rates ranging from 2.00% to 5.00% were issued on December 16, 2014, to refund the District's outstanding Special Tax Bonds, Series 2004 maturing on and after September 1, 2015. Interest on the Bonds is payable semi-annually on March 1 and September 1. The date for the final maturity of Bonds is September 1, 2030. The amount of Series 2014 Bonds Outstanding as of September 30, 2023 is \$7,305,000.

There are no remaining unissued bonds authorized for the District.

A Special Tax is levied each year to pay the principal and interest obligations on the Bonds of the District. The amount levied each year is determined by the Special Tax formula and can vary from year to year but shall not exceed the maximum authorized (or permitted) Special Tax rates. The amount levied for Fiscal Year 2023-24 was \$1,303,641.18.

Table 2-1 Special Tax Levy

Land Use Category	Description	Parcels	Special Tax Levied FY 2023-24	Maximum Tax FY 2023-24	% of Maximum ¹ Tax	Series 2014 Bonds Outstanding	Total Assessed Value FY 2023-24	Value-to- Lien Ratio
Developed	Single Family Property	3,813	\$884,616	\$898,610	98.44%	\$4,956,977	\$1,152,910,229	232.58:1
Developed	Non-Residential Property	8	\$9,503	\$9,503	100.00%	\$53,249	\$21,269,278	399.43:1
IA	Initial Taxable Property	31	\$213,894	\$584,324	36.61%	\$1,198,561	\$16,458,814	13.73:1
UP	Undeveloped Property	405	\$195,629	\$534,438	36.60%	\$1,096,212	\$78,290,614	71.42:1
Total		4,257	\$1,303,641	\$2,026,875	64.32%	\$7,305,000	\$1,268,928,935	173.71:1

¹ Percentages represent the amount of the FY 2023-24 Special Tax Levy relative to the Maximum Tax for each Land Use Category. Annual Continuing Disclosure Report for Fiscal Year ending June 30, 2023 Riverside County CFD No. 03-1 (Newport Road), Series 2014

The following tables present certain property ownership data, parcel information, and the development status of the District.

Table 3-1
Largest Property Owners Based on Total Special Taxes Levied
Fiscal Year 2023-24

Owner	Parcels	Total Special Taxes FY 2023-24	% of Total Special Taxes	Total AV ² FY 2023-24	% of Total AV
BRPLD	420	\$97,440.00	7.47%	\$8,156,400	0.64%
RHV VALLEY GLEN	13	\$53,461.52	4.10%	\$4,421,696	0.35%
FORESTAR (USA) REAL ESTATE GROUP INC	222	\$51,504.00	3.95%	\$8,158,888	0.64%
SAN PEDRO FARM RANCON	1	\$48,002.68	3.68%	\$1,662,967	0.13%
GM GABRYCH FAMILY LP	184	\$42,688.00	3.27%	\$3,569,798	0.28%
SR CONESTOGA	5	\$41,932.26	3.22%	\$4,949,396	0.39%
SALT CREEK I	1	\$35,739.60	2.74%	\$289,055	0.02%
COPPER SKYE-MENIFEE	306	\$34,453.40	2.64%	\$10,473,712	0.83%
KB HOME COASTAL INC	73	\$32,696.96	2.51%	\$7,173,231	0.57%
SALT CREEK II	3	\$27,715.90	2.13%	\$145,719	0.01%
Subtotal	1,228	\$465,634.32	35.72%	\$49,000,862	3.86%
All Others	3,029	\$838,006.86	64.28%	\$1,219,928,073	96.14%
Total	4,257	\$1,303,641.18	100.00%	\$1,268,928,935	100.00%

Table 3-2
Value-to-Lien Ratios Based on Assessed Values and Bonds Outstanding³

		Total AV FY	% of	Series 2014	%	Value-to-
Value-to-Lien	Parcels	2023-24	Total AV	Bonds Outstanding	Outstanding	Lien
Less than 5.00:14	128	\$1,115,254	0.09%	\$626,289	8.57%	1.78:1
Between 5.01 – 45.00:1	1,265	\$54,723,786	4.31%	\$2,913,139	39.88%	18.79:1
Between 45.01 – 85.00:1	28	\$15,990,963	1.26%	\$252,874	3.46%	63.24:1
Between 85.01 – 125.00:1	26	\$10,569,862	0.83%	\$98,986	1.36%	106.78:1
Between 125.01 – 165.00:1	34	\$19,474,562	1.53%	\$122,536	1.68%	158.93:1
Between 165.01 – 205.00:1	116	\$31,636,595	2.49%	\$170,773	2.34%	185.26:1
Between 205.01 – 245.00:1	142	\$48,579,378	3.83%	\$213,506	2.92%	227.53:1
Between 245.01 – 285.00:1	261	\$85,228,055	6.72%	\$317,596	4.35%	268.35:1
Between 285.01 – 325.00:1	602	\$214,464,277	16.90%	\$698,751	9.57%	306.93:1
Between 325.01 – 365.00:1	359	\$136,181,811	10.73%	\$404,276	5.53%	336.85:1
Greater than 365.01:1 ⁵	1,296	\$650,964,392	51.30%	\$1,486,274	20.35%	437.98:1
Total	4,257	\$1,268,928,935	100.00%	\$7,305,000	100.00%	173.71:1

² Assessed Valuation (AV) is based on information provided in the Riverside County Assessor's records for Fiscal Year 2023-24 and may or may not accurately reflect true market value.

³ Principal Amount of Bonds Outstanding is as of September 30, 2023.


⁴ Minimum value-to-lien is 0.00:1. There are 11 parcels with a value-to-lien of 0.00:1 due to not having AV, though they are still subject to the special tax.

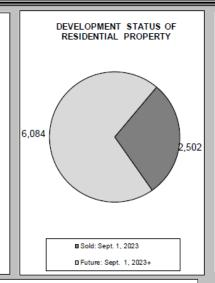
⁵ Maximum value-to-lien is 3,568.79:1

COMMUNITY FACILITIES DISTRICT NO.03-1 NEWPORT ROAD

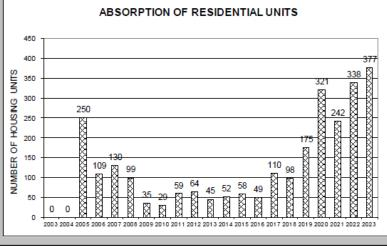
OVERVIEW OF DEVELOPMENT STATUS AND ABSORPTION

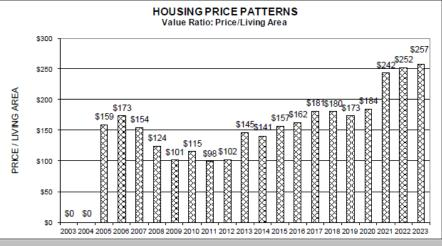
(Definition of Absorption = Built and Occupied)











The following table summarizes the number of delinquent parcels, the amount delinquent, the delinquency charges⁶, and the amount due⁷ for each Fiscal Year. Delinquencies and delinquency charges are calculated as of September 30, 2023. There are no delinquent property owners responsible for more than 5% of the annual special tax levy.

Table 5-1
Special Tax Delinquency Summary

			Delinquent		Total		
	Special Taxes	Parcels	Special	Delinquency	Amount	Delinquent	%
Fiscal Year	Levied	Levied	Taxes	Charges	Due	Parcels	Delinquent
2010-11	\$1,715,486.82	1,460	\$0.00	\$0.00	\$0.00	0	0.00%
2011-12	\$1,511,180.40	1,460	\$903.00	\$1,918.88	\$2,821.88	1	0.06%
2012-13	\$1,509,458.52	1,453	\$0.00	\$0.00	\$0.00	0	0.00%
2013-14	\$1,491,023.44	1,453	\$0.00	\$0.00	\$0.00	0	0.00%
2014-15	\$1,486,769.82	1,453	\$0.00	\$0.00	\$0.00	0	0.00%
2015-16	\$1,335,674.94	1,441	\$0.00	\$0.00	\$0.00	0	0.00%
2016-17	\$1,341,755.96	1,690	\$0.00	\$0.00	\$0.00	0	0.00%
2017-18	\$1,339,008.92	1,924	\$0.00	\$0.00	\$0.00	0	0.00%
2018-19	\$1,331,669.58	2,293	\$232.00	\$200.68	\$432.68	1	0.02%
2019-20	\$1,332,551.74	2,734	\$464.00	\$317.84	\$781.84	3	0.03%
2020-21	\$1,340,517.94	2,810	\$580.00	\$292.90	\$872.90	3	0.04%
2021-22	\$1,338,112.54	3,795	\$1,160.00	\$377.00	\$1,537.00	6	0.09%
2022-23	\$1,319,065.58	3,869	\$2,436.00	\$353.22	\$2,789.22	13	0.18%
Total	\$18,392,276.20	·	\$5,775.00	\$3,460.52	\$9,235.52	17	0.03%

There are no delinquent property owners who represent more than 5% of the annual Special Tax levy.

Funds Available for the Payment of Scheduled Debt Service

The current year's levy of \$1,303,641.18 is expected to generate sufficient revenue to cover the full year's debt service of \$1,268,425.00, without impacting the Reserve Fund.

Foreclosure Covenant

The District will covenant in the Indenture with and for the benefit of the Owners of the Series 2014 Bonds that the Community Facilities District will commence appropriate judicial foreclosure proceedings against parcels with total Special Tax delinquencies in excess of \$5,000 (not including interest and penalties thereon) by the October 1 following the close of each Fiscal Year in which the last of such Special Taxes were due and will commence appropriate judicial foreclosure proceedings against all parcels with delinquent Special Taxes by the October 1 following the close of each Fiscal Year in which it receives Special Taxes in an amount which is less than 95% of the total Special Taxes levied in such Fiscal Year, and diligently pursue to completion such foreclosure proceedings. However, notwithstanding the foregoing, the District may elect to accept payment from a property owner of at least the enrolled amount but less than the full amount of the penalties, interest, costs and attorneys' fees related to a Special Tax delinquency, if permitted by law. Additionally, notwithstanding the foregoing, in certain instances the amount of a Special Tax delinquency on a particular parcel is so small that

⁶ These charges include a 10% penalty on each past due installment and 1.5% per month "redemption penalty" (or "interest") on the original delinquent amount, which begins to accrue July 1 of the tax year following the delinquency.

⁷ In addition to the amount due, parcels which have an existing foreclosure judgment recorded against them will include judicial foreclosure costs not included in this column.

the cost of appropriate foreclosure proceedings will far exceed the Special Tax delinquency and in such cases foreclosure proceedings may be delayed by the District until there are sufficient Special Tax delinquencies accruing to such parcel (including interest and penalties thereon) to warrant the foreclosure proceedings cost.

As of September 30, 2023, there are no foreclosure actions within the District. As of the filing of this report, the District has commenced appropriate foreclosure proceedings in accordance with the Foreclosure Covenant.

Section 6 Bond Funds

Table 6-1
Investment Portfolio as of September 30, 2023⁸

Fund Description	Fund Balance
Special Tax Fund	\$258,510.96
Bond Fund	\$245.11
Reserve Fund	\$1,278,318.76
Admin Exp Fund	\$8,412.46
Earnings Fund	\$67,291.27
Total	\$1,612,778.56

Reserve Fund

The Reserve Fund must be maintained at the Reserve Requirement which is defined, as of any date of calculation, as an amount equal to the lesser of (a) Maximum Annual Debt Service on the Outstanding Bonds, (b) 10% of the total original principal amount of the Bonds, or (c) 125% of average Annual Debt Service on the Outstanding Bonds. In the event that Special Tax revenue is insufficient to pay debt service, money may be transferred from this Fund to the appropriate account of the Bond Fund. The Reserve Fund will then be replenished by increasing the next year's Special Tax levy to the extent permitted by law. As of September 30, 2023 the balance in the Reserve Fund was \$1,278,318.76 and the Reserve Requirement was \$1,268,425.00.

Financial Statements

PLEASE NOTE: The Riverside County Fiscal Year 2022-23 Annual Comprehensive Financial Report (CAFR) is submitted to the Municipal Securities Rulemaking Board using EMMA (Electronic Municipal Market Access) under separate cover and is incorporated herein by reference.

⁸ All investments are in compliance with "authorized investments" as defined in the Series 2014 Indenture, and in accordance with County of Riverside Land Secured Financing District Investment Policy B-19.

The following events as set forth in Rule 15c2-12 promulgated by the Securities and Exchange Commission are considered material by the District.

	Significant Events	Occurred in FY 2022-23
1.	Principal and interest payment delinquencies.	Not Applicable
2.	Unscheduled draws on debt service reserves reflecting financial difficulties.	Not Applicable
3.	Unscheduled draws on credit enhancements reflecting financial difficulties.	Not Applicable
4.	Substitution of credit or liquidity providers, or their failure to perform.	Not Applicable
5.	Adverse tax opinions or issuance by the Internal Revenue Service of proposed or final determination of taxability or of a Notice of Proposed Issue (IRS Form 5701 TEB).	Not Applicable
6.	Tender offers.	Not Applicable
7.	Defeasances.	Not Applicable
8.	Rating changes.	Not Applicable
9.	Bankruptcy, insolvency, receivership or similar event of the Community Facilities District.	Not Applicable
10.	Unless described in paragraph (v) of subsection (a) of this Section, other material notices or determinations by the Internal Revenue Service with respect to the tax status of the Series 2012 Bonds.	Not Applicable
11.	Modification to rights of holders of the Series 2014 Bonds.	Not Applicable
12.	Optional, unscheduled or contingent Series 2014 Bond calls.	Not Applicable
13.	Release, substitution, or sale of property securing repayment of the Series 2012 Bonds.	Not Applicable
14.	Non-payment related defaults.	Not Applicable
15.	The consummation of a merger, consolidation, or acquisition involving an obligated person or the sale of all or substantially all of the assets of the obligated person, other than in the ordinary course of business, the entry into a definitive agreement to undertake such an action or the termination of a definitive agreement relating to any such actions, other than pursuant to its terms.	Not Applicable
16.	Appointment of a successor or additional Trustee, or the change of name of a Trustee.	Not Applicable

Notwithstanding the foregoing, notices of Listed Events described in Section 4a, subsection (7) and Section 4b, subsection (3) of the Continuing Disclosure Certificate need not be given any earlier than the notice (if any) of the underlying event is given to holders of affected Series 2014 Bonds pursuant to the Indenture.

					11/	-
Δ	וש	וש	ы	N	IX	Δ

Debt Service Schedule





County of Riverside

681301 - CFD 03-1 (Newport Road) Series 2014

Payment	Interest	Duinning	Principal	lutorest	Semi Annual	Annual	Call
Date	Rate	Principal	Outstanding	Interest	Debt Service	Debt Service	Premium
3/1/2015			\$14,390,000.00	\$124,274.74	\$124,274.74		0.0000%
9/1/2015	2.0000%	\$860,000.00	\$13,530,000.00	\$298,259.38	\$1,158,259.38	\$1,282,534.12	0.0000%
3/1/2016			\$13,530,000.00	\$289,659.38	\$289,659.38		0.0000%
9/1/2016	3.0000%	\$700,000.00	\$12,830,000.00	\$289,659.38	\$989,659.38	\$1,279,318.76	0.0000%
3/1/2017			\$12,830,000.00	\$279,159.38	\$279,159.38		0.0000%
9/1/2017	3.0000%	\$720,000.00	\$12,110,000.00	\$279,159.38	\$999,159.38	\$1,278,318.76	0.0000%
3/1/2018			\$12,110,000.00	\$268,359.38	\$268,359.38		0.0000%
9/1/2018	3.0000%	\$740,000.00	\$11,370,000.00	\$268,359.38	\$1,008,359.38	\$1,276,718.76	0.0000%
3/1/2019			\$11,370,000.00	\$257,259.38	\$257,259.38		0.0000%
9/1/2019	3.0000%	\$760,000.00	\$10,610,000.00	\$257,259.38	\$1,017,259.38	\$1,274,518.76	0.0000%
3/1/2020			\$10,610,000.00	\$245,859.38	\$245,859.38		0.0000%
9/1/2020	4.0000%	\$780,000.00	\$9,830,000.00	\$245,859.38	\$1,025,859.38	\$1,271,718.76	0.0000%
3/1/2021			\$9,830,000.00	\$230,259.38	\$230,259.38		0.0000%
9/1/2021	4.0000%	\$810,000.00	\$9,020,000.00	\$230,259.38	\$1,040,259.38	\$1,270,518.76	0.0000%
3/1/2022			\$9,020,000.00	\$214,059.38	\$214,059.38		0.0000%
9/1/2022	4.0000%	\$840,000.00	\$8,180,000.00	\$214,059.38	\$1,054,059.38	\$1,268,118.76	0.0000%
3/1/2023			\$8,180,000.00	\$197,259.38	\$197,259.38		0.0000%
9/1/2023	4.1250%	\$875,000.00	\$7,305,000.00	\$197,259.38	\$1,072,259.38	\$1,269,518.76	0.0000%
3/1/2024			\$7,305,000.00	\$179,212.50	\$179,212.50		0.0000%
9/1/2024	4.2500%	\$910,000.00	\$6,395,000.00	\$179,212.50	\$1,089,212.50	\$1,268,425.00	0.0000%
3/1/2025			\$6,395,000.00	\$159,875.00	\$159,875.00		0.0000%
9/1/2025	5.0000%	\$945,000.00	\$5,450,000.00	\$159,875.00	\$1,104,875.00	\$1,264,750.00	0.0000%
3/1/2026			\$5,450,000.00	\$136,250.00	\$136,250.00		0.0000%
9/1/2026	5.0000%	\$990,000.00	\$4,460,000.00	\$136,250.00	\$1,126,250.00	\$1,262,500.00	0.0000%
3/1/2027			\$4,460,000.00	\$111,500.00	\$111,500.00		0.0000%
9/1/2027	5.0000%	\$1,040,000.00	\$3,420,000.00	\$111,500.00	\$1,151,500.00	\$1,263,000.00	0.0000%
3/1/2028			\$3,420,000.00	\$85,500.00	\$85,500.00		0.0000%
9/1/2028	5.0000%	\$1,085,000.00	\$2,335,000.00	\$85,500.00	\$1,170,500.00	\$1,256,000.00	0.0000%
3/1/2029			\$2,335,000.00	\$58,375.00	\$58,375.00		0.0000%
9/1/2029	5.0000%	\$1,140,000.00	\$1,195,000.00	\$58,375.00	\$1,198,375.00	\$1,256,750.00	0.0000%
3/1/2030			\$1,195,000.00	\$29,875.00	\$29,875.00		0.0000%
9/1/2030	5.0000%	\$1,195,000.00	\$0.00	\$29,875.00	\$1,224,875.00	\$1,254,750.00	0.0000%
Totals:		\$14,390,000.00		\$5,907,459.20	\$20,297,459.20	\$20,297,459.20	

 Bond Issue Date:
 12/16/2014

 Original Bond Principal:
 \$14,390,000.00

Αŀ	P	Ŀľ	VΙ	וע	Х	В

District Boundary Map



CLERK OF THE BOARD OF SUPERVISORS I HEMEDY CERTIFY THAT THE WITHIN MAP SHOWING PROPOSED BOUNDARIES OF COMMUNITY EXCITIUE DISTRICT NO 31 (NEWFORT SOAD), OF THE GOAD OF SUPERVISOR OF SUPERVISO CLERK OF THE WARD OF SUPERVISORS ALCINITA MYS COMMUNITY FACILITIES DISTRICT NO. 03-1 (NEWPORT ROAD)
COUNTY OF RIVERSIDE, STATE OF CALIFORNIA **PROPOSED BOUNDARIES** NOT A PART 455 Lit. - Cont on 00 08 33+ FILED IN THE CIFFICE OF THE COUNTY BURNEYOR OF RIVERIOUS COUNTY, BRAYE OF CALIFORNIA, THIS. 27 PM DAY OF MICCLE... 2003 BARY 1. DRISO, RIVERSIDE COJNTY ARSEBUORS-CLENK-RECORDER DOLAS, BRANDO -(EGEND) SHEET 1 OF 1 SHEETS ALEYCINDOS HOL TO BOWE CHALLENGED AREAS

W.O. 02-0108



951.200.8600

yin fi www.webbmfinance.com